2012 Fire Season Review

Northwest Colorado District



UPPER COLORADO RIVER INTERAGENCY FIRE MANAGEMENT

NPS Colorado National Monument BLM Northwest Colorado District USFS White River, Grand Mesa and Uncompangre National Forests

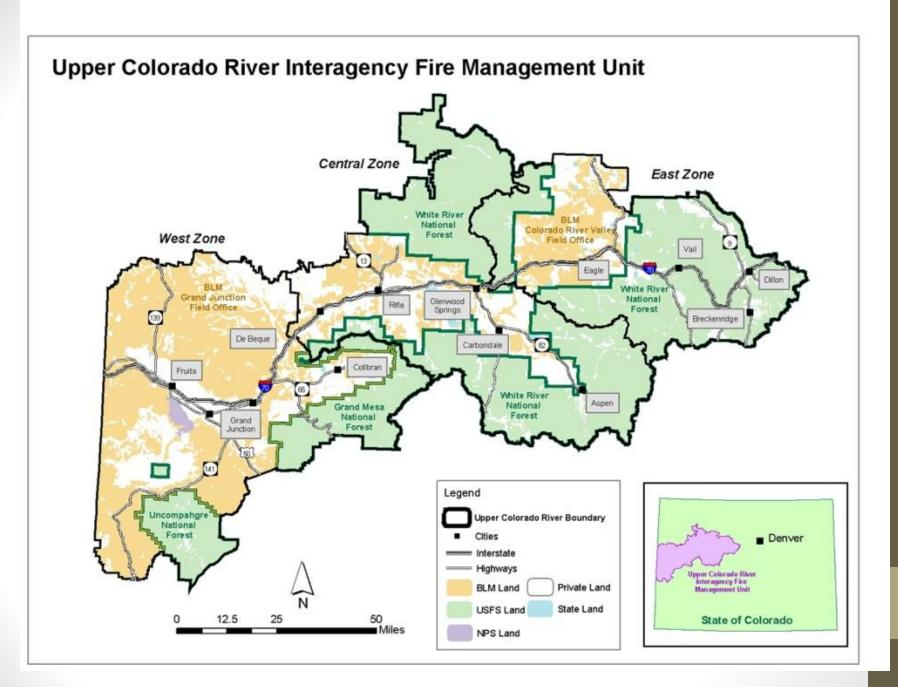


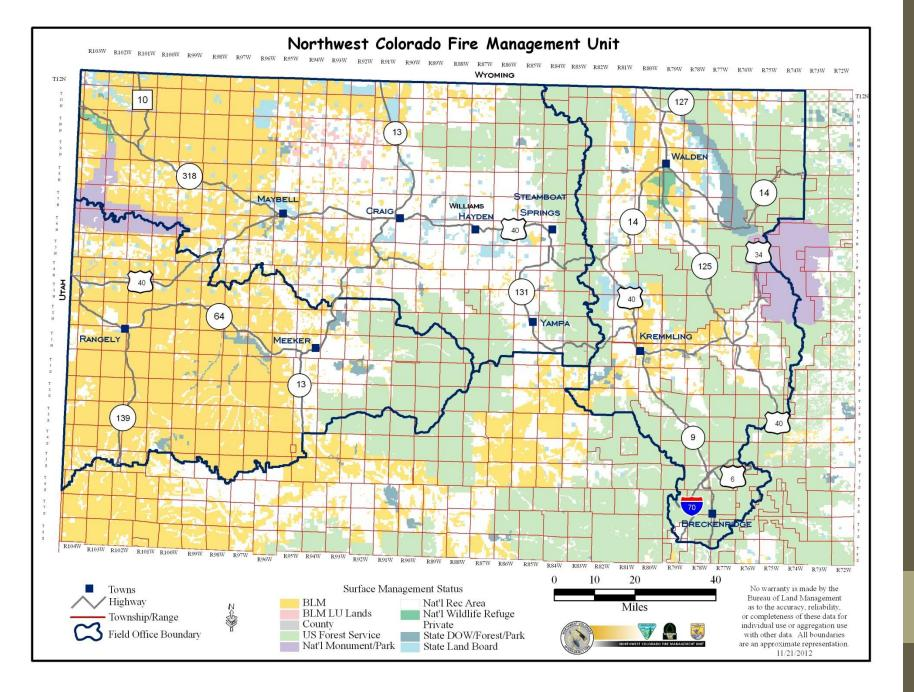


Overview

- Fire unit boundaries
- 2012 conditions
- Fire season stats
- Fire restriction discussion

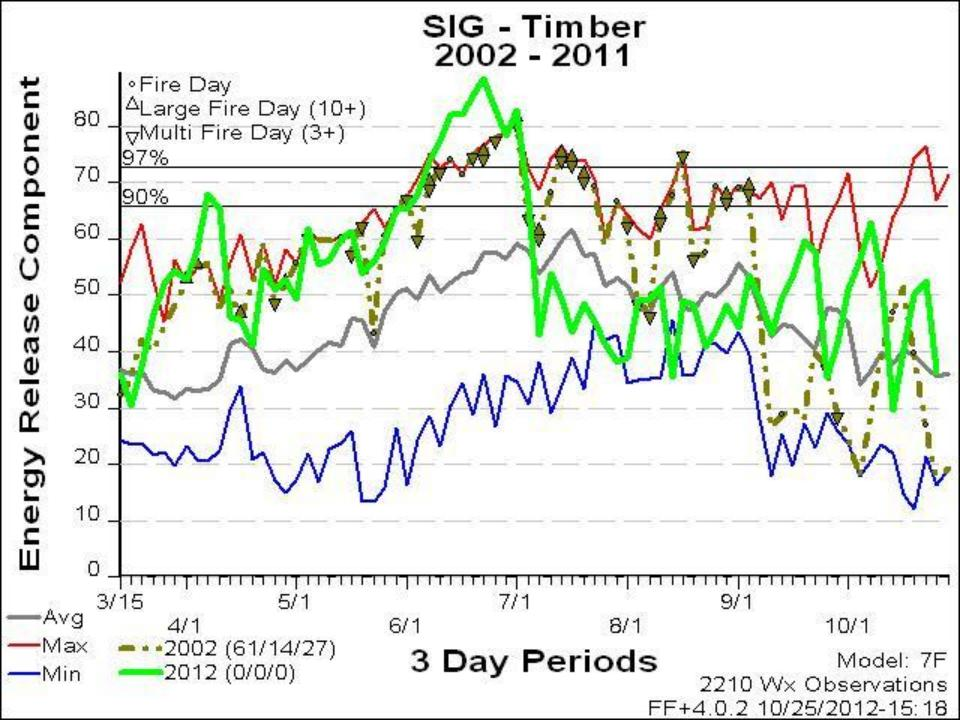






Extreme conditions

- Fuel moisture as dry or dryer than 2002
- Light to heavy fuels all extremely dry 1000HR fuels typically average 9-11% in May 2012 samples were as low as 5% in NW Colorado
- Dry conditions began early



Colorado Fire Season Starts Early

- Lower North Fork in Jefferson County
- March 26
- Set tone early, statewide implications



What we saw

- Northwest Unit
 - 211 fires burned 12,250 acres
 - Wolf Fire: 5,126 acres
 - 1 Prescribed Burn completed prior to restrictions (Long Mtn 700 acres)
 - Stage 2 Fire restrictions
 - Escaped agricultural burns problematic

- Upper Colo River
 - 205 fires burned 16,400 acres
 - Pine Ridge: 14,000 acres
 - No prescribed burns
 - Stage 2 Fire restrictions

Fire Restrictions

- Tool to mitigate risk of human-started fires
- Degree of restriction increases with stages, 1-3 (handout)
- Based on science (ERCs), anticipated conditions, coordination with counties (handout)

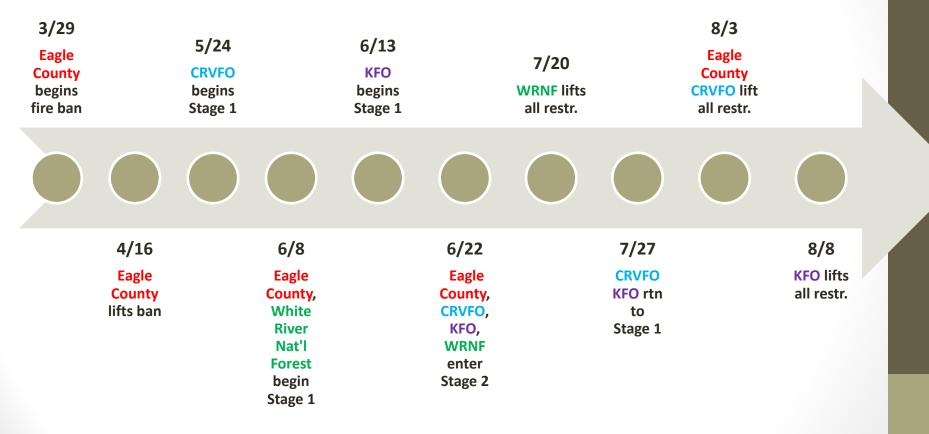
Fire Restriction Challenges

- Conditions vary by area, elevation
 - UCR ranges from 4,300 feet to 14,200 feet
- Condition severity can increase and decrease multiple times a season
- County and Field Office boundaries
 - Multiple counties in a field office
 - Many counties include boundaries of more than one field office

Challenges: Multiple Counties

- CRVFO Eagle, Garfield, Mesa, Pitkin, Summit
- GJFO Garfield, Mesa, Delta, Montrose
- Kremmling Eagle, Jackson, Grand
- Little Snake Moffat, Rio Blanco, Routt
- White River Garfield, Moffat, Rio Blanco

Fire restriction example: Lands in Eagle County 2012



Fire Restriction Challenges

- Counties have multiple Protection Districts within their boundaries
- Planned burns may come into prescription during federal restrictions or county fire bans
- Communicating where, why, when to public is challenging

Questions for the NW RAC

- What are your general thoughts on fire restrictions and our process?
- Are restrictions and the process valid in the public's eyes?
- Any suggestions for us?
- What are your thoughts about conducting prescribed fires (when conditions are right) in areas with county burn bans?